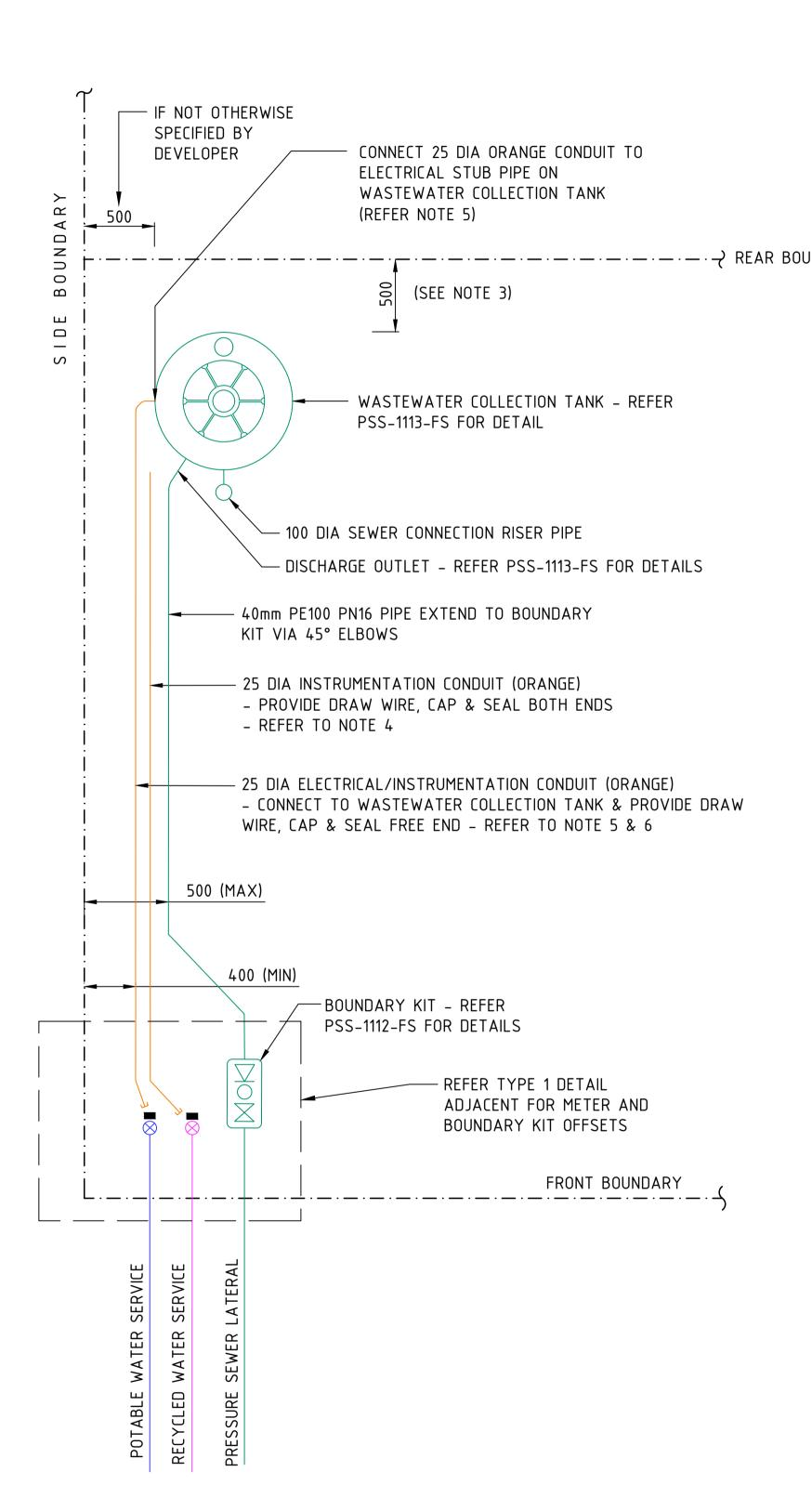
- 1. WHERE RETAINING WALLS ARE INSTALLED, REFER DRAWING FSI-SK03B-FS
- https://information.altogethergroup.com.au/governance/Land\_Housing/FSI-SK03B-FS.pdf

  2. WHERE STORMWATER EASEMENTS EXIST, SPECIFIED DIMENSIONS APPLY TO EDGE OF THE EASEMENT.
- 3. ALL CONDUIT BENDS ARE TO BE LONG RADIUS, SWEEP TYPE.



ON-LOT INFRASTRUCTURE SETOUT DETAILS - TYPE 2

- TANK IN REAR OF PROPERTY (STANDARD LOT) \*

FOR TANK BURIAL DEPTH SPECIFICATION—
REFER DRAWING FSI-SK03A-FS AND FSI-SK03B-FS

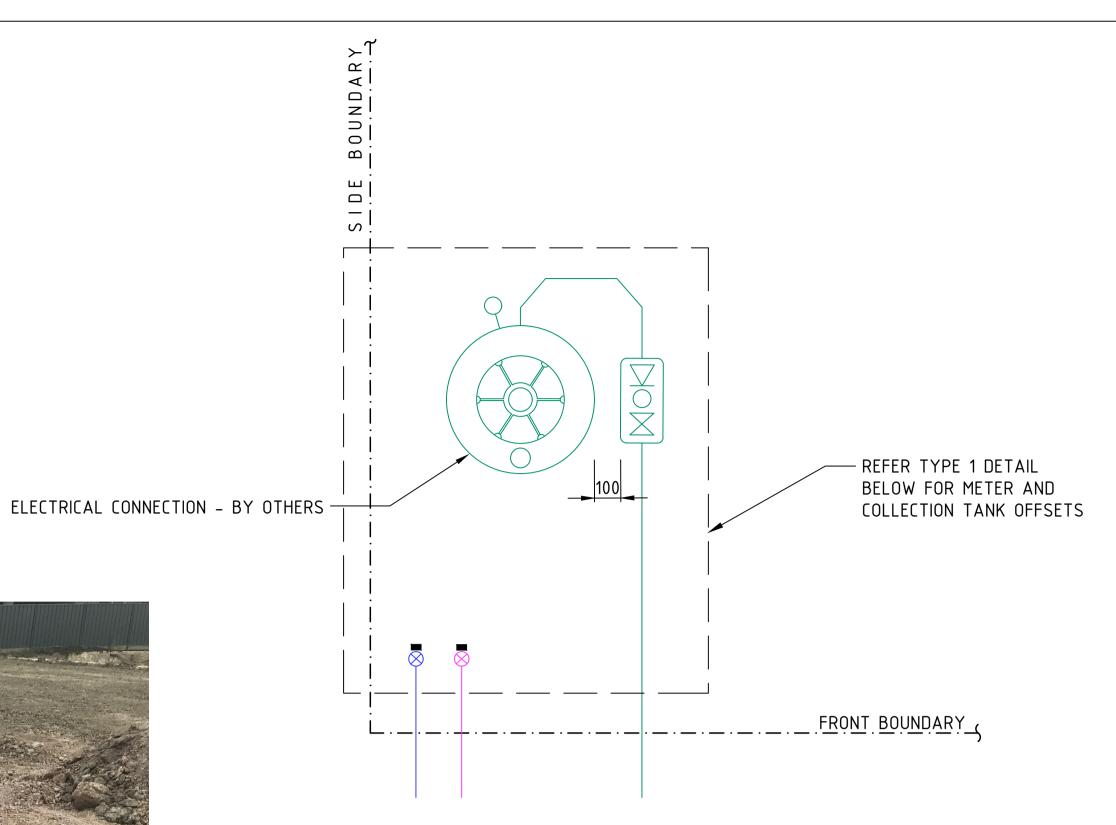


## DENOTES:

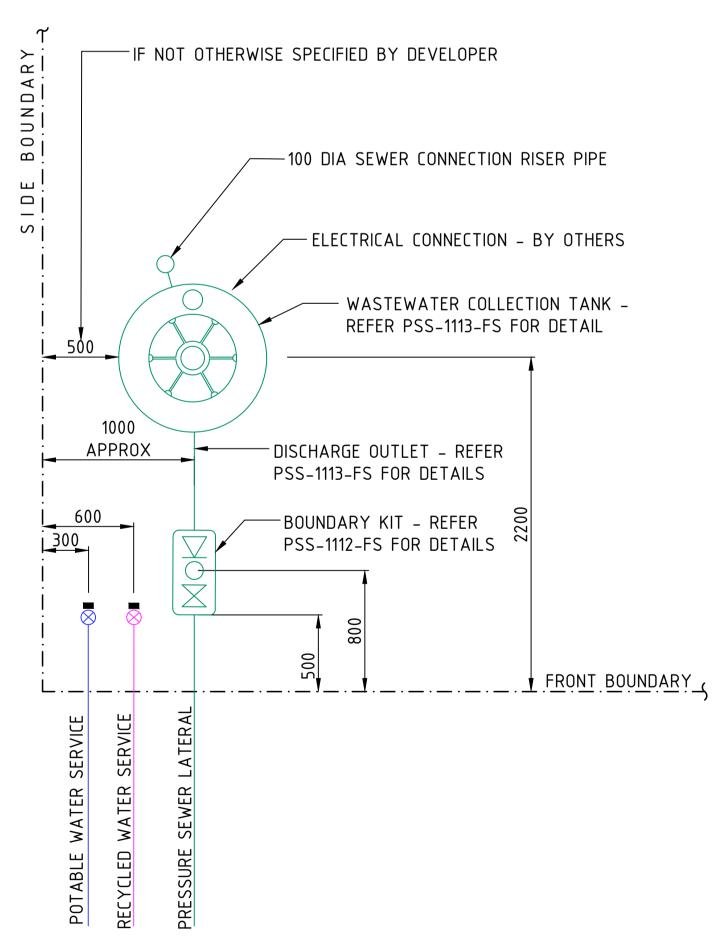
- HARDWOOD SUPPORT STAKES
- CONDUIT END CAPPED ABOVE GROUND

## \*NON-STANDARD LOTS INCLUDE:

- LOTS WITH RETAINING WALLS REFER TO FSI-SK03B-FS
- LOTS WITH BATTERS OR SLOPES REFER TO FSI-SK03A-FS
- REDUCED AREA LOTS REFER FSI–SK04–FS
- LOTS GREATER THAN 1000m<sup>2</sup> REFER FSI-SK05-FS



ON-LOT INFRASTRUCTURE SETOUT DETAILS - TYPE 3
- TANK AT FRONT OF PROPERTY (STANDARD LOT) \*



ON-LOT INFRASTRUCTURE SETOUT DETAILS - TYPE 1
- TANK AT FRONT OF PROPERTY (STANDARD LOT) \*

8	22/06/21	ALTOGETHER UPDATES	KG	NC		
7	12/04/19	ADDED "TYPE 3" CONFIGURATION	NC	NC	DESIGNED:	CK
6	10/05/17	REVISED BOUNDARY OFFSETS - PIPE AND CONDUIT	NC	NC	1	
5	28/07/16	REVISED LAYOUT AND NOTES	SK	NC	DRAWN:	SR
4	01/04/16	VARIOUS AMENDMENTS AS PER FS REQUIREMENTS	CK	NC		
Э	11/01/16	WASTEWATER TANK CLEARANCE AMENDED	CK	NC	CHECKED:	RS
REV	DATE	DESCRIPTION	BY	APPROVED		.,.



DRG TITLE.	NOT TO SCALE		
ON-LOT INFRASTRUCTURE INSTALLATION SET OUT DETAILS	DRG No. FSI-1000-FS	{	